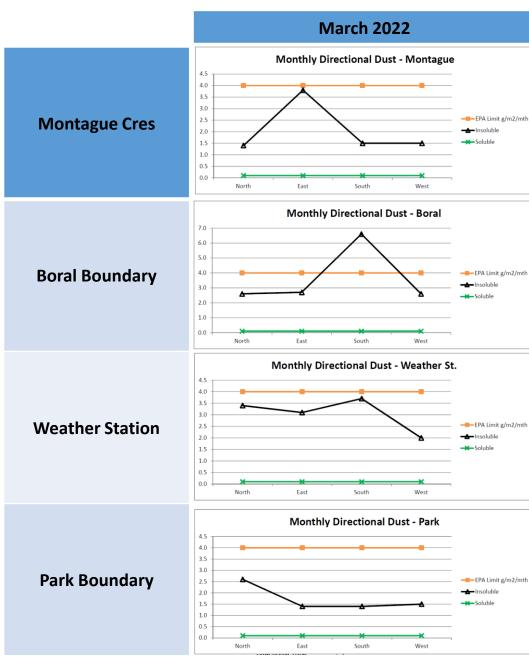
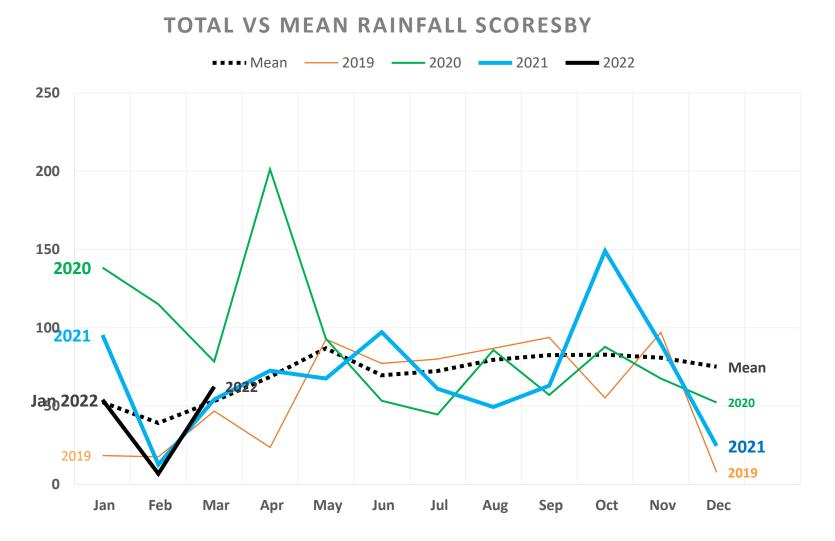
Soluble & Insoluble Dust Data





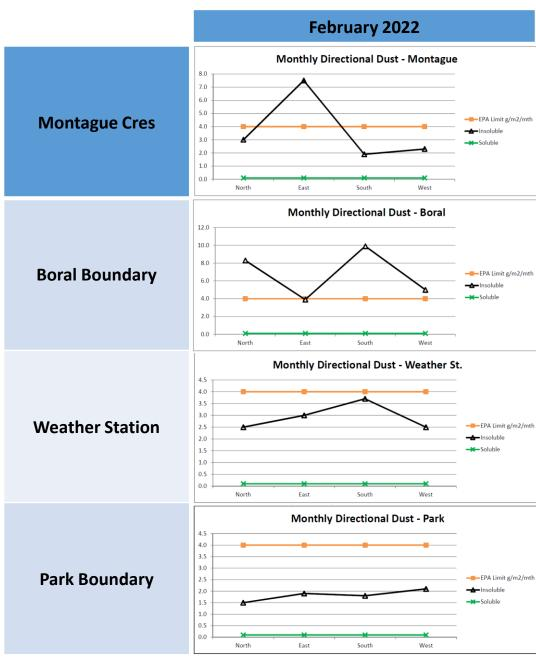
Comments.

Date range 10/2 – 11/3/22. Montague readings low, but higher from the East. Boral Boundary gauge high from the South. Weather Station & Park Boundary gauges low. http://www.bom.gov.au/jsp/ncc/cdio/weatherData/av?p_nccObsCode=136&p_display_type=dailyDataFile&p_startYear=&p_c=&p_stn_num=086104



Statistic	<u>Jan</u>	Eeb	Mar	Apr	May	Jun	Jul	Aug	Sep	Oct	Nov	Dec
Mean	53.8	52.6	53.2	68.6	86.9	69.6	72.4	79.5	82.2	82.5	80.9	75.1
Median	52.4	39.2	46.8	64.7	83.1	64.6	70.6	82.4	78.3	77.8	72.5	72.2

Soluble & Insoluble Dust Data





Comments.

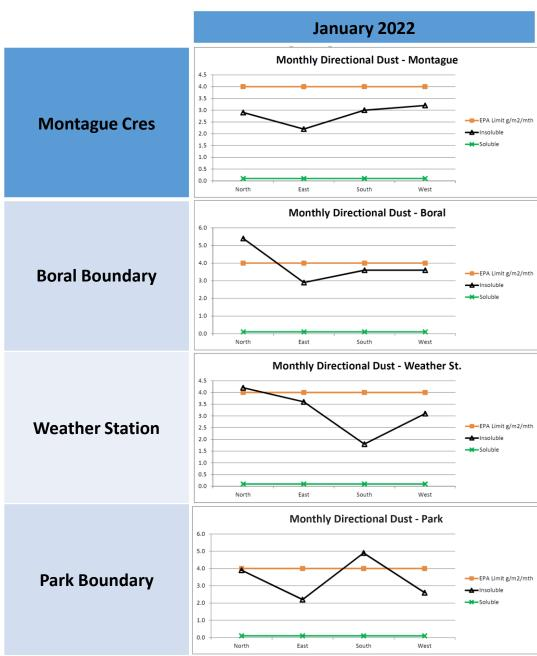
Date range 12/1 -10/2/22.

February rainfall very low.

Montague reading high from the East, indicating external dust sources. Boral Boundary gauge high from North & South.

Weather Station & Park Boundary gauges low.

Soluble & Insoluble Dust Data





Comments.

Levels were low in all gauges, except Park & Boral Boundary. The north reading on the Boral Boundary gauge and the South reading on the Park Boundary gauge indicate external dust sources.